#### **Mobile Geomarketing Solutions at WIGeoGIS**



Senthanal Sirpi MANOHAR, M.Sc, Software Developer

26. November 2014 / LBS 2014, Vienna

# WIGeoGIS **Agenda** 1. Who we are 2. WIGeoGIS Customers 3. WebGIS Business Areas 4. Lessons Learned 5. Implementation Insights cebreaker party

wigeogis.com

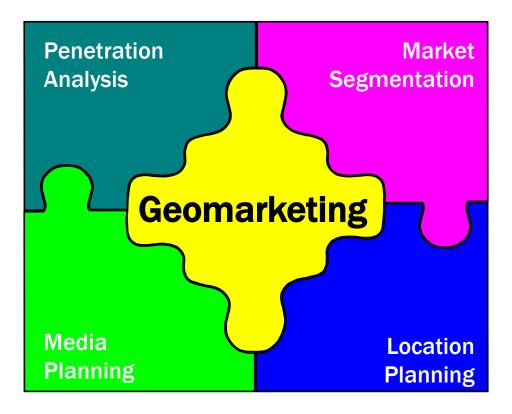
#### 1. Who we are?



#### WIGeoGIS

- European company based in Vienna, since 1993
- Private company(GmbH, 100% self-financed)
- 40 Employees, 3 locations
- ~300 customers, european wide
- ESRI Partner, Bing Maps and TomTom exclusive data distributor(Germany, Austria and East European)
- Turn Over 5 Mio EUR p.a.

- What we offer?
  - Software solutions
  - Business Consulting



#### 2. WIGeoGIS Customers



**Financial Services** 







**Retail Chains** 











Mehr bewegen. OMV

Manufacturing











makes a difference

Media-/Marketing

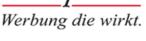












Telecommunication/ Transportation









Public Sector, R&D









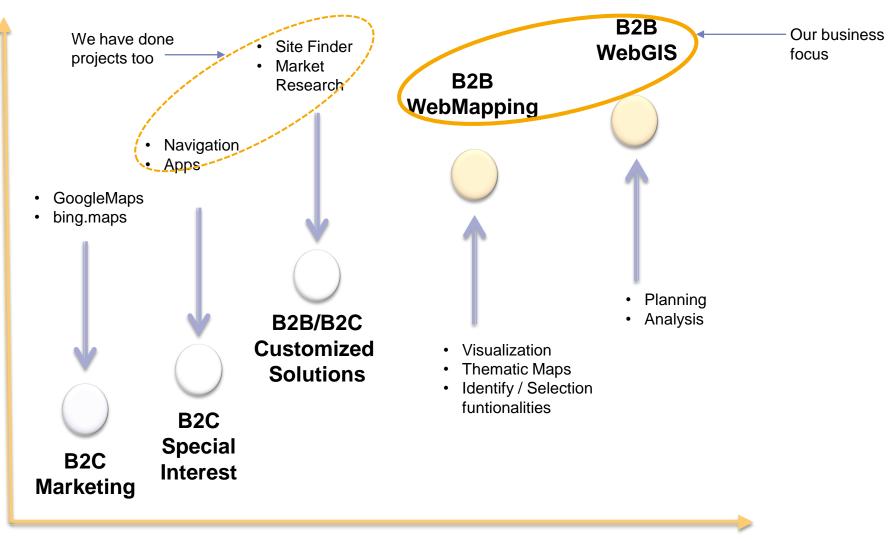




# **Tailor-made Requirements**

#### 3. WebGIS Business Areas





Complexity (in terms of usage)

#### 4. Lessons Learned(1)

- Case study
  - Adopting solutions to touch based devices
  - Carry business analytics to field work

Collaborative working processes like editing, adding,

sharing...







### Impressions

- Focus design over features
- Customization
- Influences by facebook, twitter( fb like menu button )



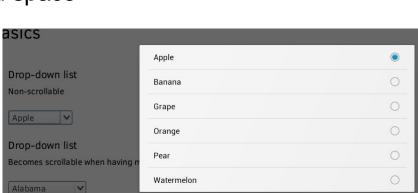
#### 4. Lessons Learned(2)

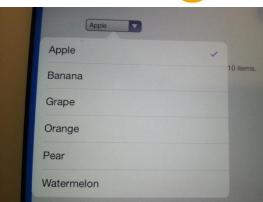
# WIGeogIS

## Arguments

- Look and feel same over platforms
- Analysis wizard via Modal vs Overlay panel
- Personalization overlay panel direction left/right
- Limit input element usage keyboard space



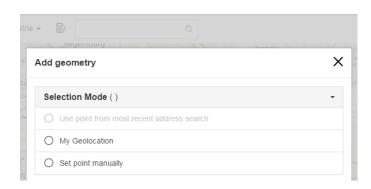


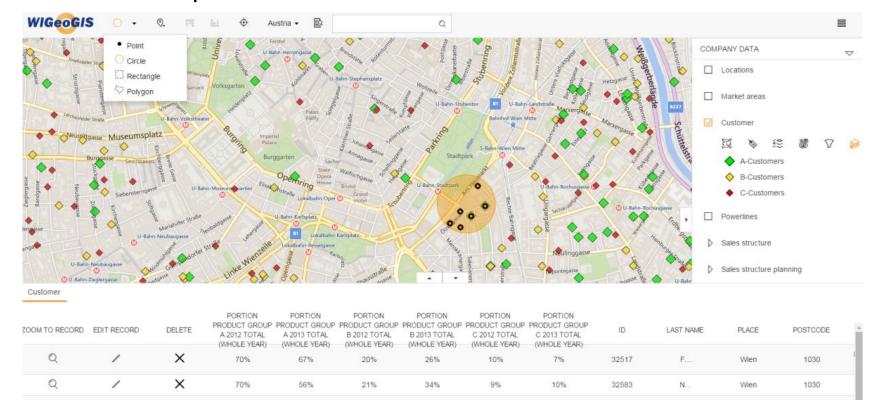


#### 4. Lessons Learned(3)

WIGeoGIS

- Things to consider
  - Touch area
  - Reduce no.of touches
  - Limit list representation of data





#### 4. Lessons Learned(4)



#### Outcomes

- Intuitive workflows
- Design are flavors, a matter of taste
- Not compromised
- User interface preferences
- Customized settings

#### 5. Implementation Insights

- Business Logic(GIS Analysis)
  - **Databases**
  - GeoServer
  - Java, Geo Tools,...







WIGeoGIS







- OpenLayers
- MVC framework
- Nodejs dev. Environment
- Touch based
- Components driven
  - Decoupled
  - Extendable, Customizeable
- Testing Unit, E2E, Analysis



OpenLayers

**PostGIS** 



























#### **WIGeoGIS** | Thanks for your attention!

Senthanal Sirpi MANOHAR

Software Developer

Belgradstraße 59

D-80796 München

Telefon: +49-89-321 998-50

sm@wigeogis.com

www.wigeogis.com

**VIENNA Office** 

Hansalgasse 3

A-1030 Wien

Telefon: +43-1-715 1987-0

vie@wigeogis.com

www.wigeogis.com

